

Planning Committee Meeting

2 February 2022



Item 3c

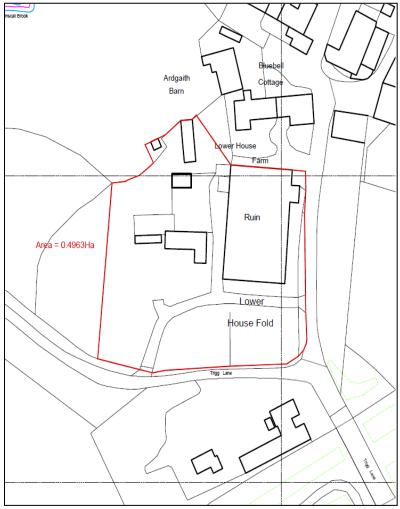
21/00958/OUT

Lower House Fold Farm, Trigg Lane, Heapey

Outline planning application for residential development (all matters reserved)

Location plan





Aerial Imagery

APPLICATION SITE



Indicative Site Plan

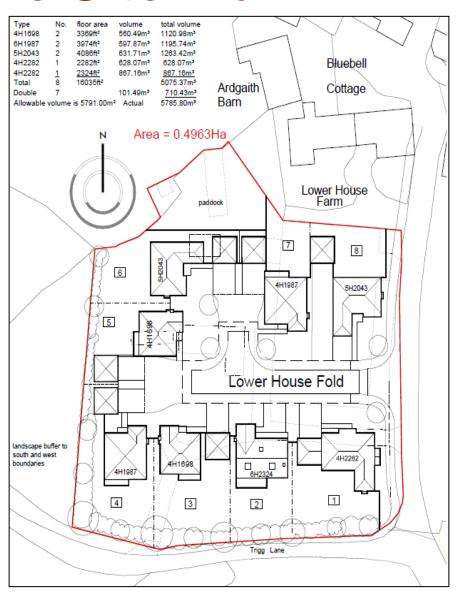


Photo – access road, facing west (application site on right)



Photo – south western corner of the site, facing north




Photo – from southern boundary



Photo – from southern boundary



Photo – from southern boundary – main building to be demolished







Photo – caravans within site







Photo – Listed building and barn



Photo – Listed building and proximity to site Application site

Listed building

